

Australian Government

Australian Centre for International Agricultural Research

Grassland degradation on the Tibetan Plateau: the role of small mammals and methods of control



ACIAR Technical Reports 67

Grassland degradation on the Tibetan Plateau: the role of small mammals and methods of control

Anthony D. Arthur, Roger P. Pech, Jiebu, Zhang Yanming and Lin Hui

> Australian Centre for International Agricultural Research Canberra 2007

The Australian Centre for International Agricultural Research (ACIAR) was established in June 1982 by an Act of the Australian Parliament. Its mandate is to help identify agricultural problems in developing countries and to commission collaborative research between Australian and developing country researchers in fields where Australia has a special research competence.

Where trade names are used, this constitutes neither endorsement of nor discrimination against any product by the Centre.

ACIAR TECHNICAL REPORTS SERIES

This series of publications contains technical information resulting from ACIAR-supported programs, projects and workshops (for which proceedings are not published), reports on Centre-supported fact-finding studies, or reports on other topics resulting from ACIAR activities. Publications in the series are distributed internationally to selected individuals and scientific institutions and are also available from ACIAR's website at <www.aciar.gov.au>.

- © Australian Centre for International Agricultural Research, GPO Box 1571, Canberra, ACT 2601
- Arthur A.D., Pech R.P., Jiebu, Zhang Y. and Lin H. 2007. Grassland degradation on the Tibetan Plateau: the role of small mammals and methods of control. ACIAR Technical Reports No. 67, 35 pp.

ISBN 978 1 86320 556 6 (print) ISBN 978 1 86320 557 3 (online)

Technical editing by Ainsley Morrissey Cover design by Design One Solutions Typesetting by Clarus Design Printing by Elect Printing

Cover: Livestock grazing on the Tibetan Plateau in early spring.

Foreword

The grasslands of the Tibetan Plateau are a unique environment: perched atop the world they have no equivalent. Some areas are at the limit of sustainable human habitation, but they are home to ancient and rich cultures, distinct fauna and flora, important relationships between man and beasts, and a physical environment that is simply breathtaking.

The phrase 'act locally, think globally' has high resonance for the Tibetan Plateau. Locally, sensitive management of the grasslands is required to sustain the ecosystem and the livelihood of the people into the future. Thinking globally, this requirement has new meaning given that the Tibetan Plateau is the headwaters of five of the most important Asian rivers: the Ganges, Mekong, Yellow, Yangtze and Brahmaputra. In this context, changes to hydrology on the Tibetan Plateau will have flow-on effects to hundreds of millions of people.

Information reported in this publication is focused locally. The extent and nature of degradation of the Tibetan grasslands is well documented and of growing concern to Chinese authorities. Populations of herbivorous 'rodents' (actually plateau pikas, which belong to the same group as rabbits) have increased along with the degradation, and the attribution of this degradation to pikas has led to large government-funded 'control' programs using poison baits.

The Chinese Academy of Sciences (CAS) approached the Australian Government for assistance with this program, particularly to assess the impact of control programs and pasture management on pika populations and forage availability. The ensuing 3-year project, jointly funded by ACIAR, AusAID, CAS, CSIRO and Tibet Autonomous Region agencies, developed rewarding relationships with several grasslands communities, introduced new wildlife sampling techniques into China, and demonstrated that current control programs are largely ineffectual in reducing pika numbers from year-to-year and have little or no effect on forage availability.

While engaged in this detailed work the team also reflected on the broader issue of grassland degradation, particularly the occurrence and impact of pikas in the context of the larger grassland herbivores such as yaks and goats. The conclusions outlined in this report are sound—and salutary.

hode have

Peter Core Chief Executive Officer Australian Centre for International Agricultural Research

Contents

Foreword	3
Summary	9
Introduction	9
Details of the study	13
Study sites	13
Control of plateau pikas	14
Measuring the response of pikas to control	15
Effects of fencing on vegetation and pika populations	18
Erosion	23
Plateau pikas and biodiversity on the plateau	28
Summary and discussion	30
Acknowledgments	33
References	34

Tables

1.	Key sites for monitoring plateau pika populations and alpine meadow in areas with different histories of pika control. Plots 'inside' the fence are grazed primarily in	
	winter and plots 'outside' the fence are grazed year-round.	14
2.	Biomass estimates throughout the study based on the equation derived from	
	measurements conducted in September 2005. We assumed the equation derived	
	from autumn data was also applicable to spring data.	21
3.	The average number of upland buzzards seen per 100 km either on the trip to and from	
	Naqu or between Naqu and our field sites. Few raptors were seen in the lower altitude	
	sections close to Lhasa and data are not shown for these sections.	29
Fiş	gures	
1.	Livestock grazing on the Tibetan Plateau in early spring.	10
2.	Number of livestock in the Tibet Autonomous Region (Anon 1990; Anon 2000). The	
	total is the number of 'sheep equivalents' based on conversions in Zhang (2003b).	11
3.	A plateau pika in its burrow entrance in early spring on the Tibetan Plateau.	11
4.	Short alpine meadow in early spring (left image) and after the summer growing season	
	(right image). The area inside the fences is reserved for winter grazing (left of fences)	
	while outside the fences grazing occurs throughout the year (right of fences).	12
5.	The locations of study sites in Naqu Prefecture, Tibet. Insert: Sites 3–6, 8 and 9 are listed	
	in Table 1; Sites 1, 2 and 7 provided anecdotal information not used for this report.	13
6.	Tibetan yaks grazing on grassland dominated by Stipa purpurea. This species occurs	
	in drainage lines and depressions with wetter soil, and is a longer, coarser grass than the	
	grasses in the alpine meadow.	14
7.	Schematic maps for the plots at the six key sites. The maps show the relationship of the	
	pika transects to local features such as fences and roads. Each 100 m section of a transect	
	is shown as a solid arrow. For most plots, the abundance of pikas was estimated using	
	ten 100 m sections. 'In' refers to the area where grazing was restricted over summer.	
	'Out' refers to areas grazed all year by livestock.	15
8.	Abundance of pikas at Sites 4 and 6 where control programs were conducted by the local	
	people. The estimates of pika abundance were conducted on two consecutive days before	
	the control programs, and on days 5, 6 and 7 of the post-control period (see Table 1).	
	The observers were Jiebu (JB), Zhang Yanming (ZY), Tony Arthur (TA) and	
	Roger Pech (RP).	16
9.	Pika population data obtained throughout the study. The lines follow the population from	
	the first count in spring 2004 to autumn 2004 to spring 2005 to autumn 2005. The dotted	
	line indicates population decline due to control. The squares indicate the starting population	
	density at locations 8 and 9 at the beginning of the study, i.e. before they were controlled.	
	'In' refers to the area where grazing was restricted over summer. 'Out' refers to areas	
	grazed all year by livestock.	17
10.	Rate of increase (<i>r</i>) over summer 2004 (grey dots and line) and summer 2005 (black dots	
	and line) plotted against the initial spring population density for each year respectively.	
	Populations indicated with open circles were controlled on either side of the fence at two	
	sites in spring 2004 and on either side of the fence at two different sites in spring 2005.	
	$r = \beta_0 + \beta_1 \ln(\text{population density of plateau pikas in number ha^{-1}) + \beta_2(\text{summer) where:}$	
	$\beta_0 = 0.155; \beta_1 = -0.037; \beta_2 = 0.0$ for 2004; and $\beta_2 = -0.027$ for 2005. Figure reproduced	
	from Pech et al. (2007).	18
11	The density of plateau pika populations (\pm se) at the end of the breeding season in	10
11.	(a) autumn 2004 and (b) autumn 2005. The darker shaded columns indicate sites that	
	were controlled in the preceding spring. Figure reproduced from Pech et al. (2007).	
	'In' refers to the area where grazing was restricted over summer. 'Out' refers to areas	
	grazed all year by livestock.	19

12.	(a) Percentage of bare ground and (b) vegetation height, throughout the study. The lines	
	track the changes from spring 2004 to autumn 2004 to spring 2005 to autumn 2005. 'In'	
	refers to the area where grazing was restricted over summer. 'Out' refers to areas grazed	20
10	all year by livestock.	20
13.	(a) The percentage of ground that was bare inside (dotted line) or outside (solid line)	
	fenced areas. (b) The height of vegetation inside (dotted line) or outside (solid line) fenced	
	areas. Areas inside fences are grazed by livestock mostly during winter. Areas outside	21
1.4	fences are grazed year round. Figure reproduced from Pech et al. (2007).	21
14.	(a) Rate of increase of pika populations over winter 2004/05 ($r = \ln(N_{t+1}/N_t)$) plotted	
	against autumn population density in 2004. More negative numbers mean greater rates of	
	decline. Solid line and solid symbols are outside fenced areas (continuous livestock grazing)	
	and dotted line and open symbols are inside fenced areas (rested in summer). (b) Population	
	density of plateau pikas in April 2005 (mean \pm se). The darker shaded columns indicate sites that were controlled in spring 2004. Figure reproduced from Pech et al. (2007). 'In' refers	>
	to the area where grazing was restricted over summer. 'Out' refers to areas grazed all year	
	by livestock.	22
15	Population density of plateau pikas (mean \pm se) at the start of the study in April 2004.	22
15.	'In' refers to the area where grazing was restricted over summer. 'Out' refers to areas	
	grazed all year by livestock.	23
16	Increase in biomass between spring and autumn on sites with and without pika control.	25
10.	Although a trend was evident, the results were not statistically significant ($F_{1.10} = 2.017$,	
	P = 0.19).	24
17.	Soil erosion in the Qinghai province. Almost the entire hard surface layer is gone	
	leaving loose soil with low productivity.	24
18.	Erosion patch, showing the loose subsoil that is exposed when the hard upper soil layer is	
	removed. Pikas often burrow into the soft soil under the hard surface layer.	25
19.	The percentage of loose soil at each site, measured using the step-point technique.	25
20.	Relationship between the percentages of loose soil measured in September 2005 and the	
	density of burrows counted in April 2005. We used the burrow count from April 2005 rather	•
	than September 2005 because the September burrow count was affected by the pika control	
	applied in April 2005 (see below). Solid line: with Site 5 (out) included with the data;	
	dotted line, with Site 5 (out) removed from the data.	26
21.	Relationship between the density of plateau pika populations and the total number of	
	burrow entrances. (a) Spring; plateau pikas $(ha^{-1}) = -3.4 + 0.0125 x$ burrow entrances	
	(ha^{-1}) (b) Autumn; plateau pikas $(ha^{-1}) = 3.58 + 0.0157$ x burrow entrances (ha^{-1}) .	
	Figure reproduced from Pech et al. (2007).	27
22.	Relationship between the number of pika burrow entrances and the abundance of	•
~~	white-rumped snowfinches in April 2005 ($F_{1,10} = 7.11, P = 0.024$).	29
23.	Estimates of the abundance of white-rumped snowfinches (mean \pm se) in September 2005	
	(autumn). There was a trend towards higher numbers inside fences, with Site 4 the main $T_{\rm eff} = 2.72$, $B = 0.112$)	20
24	exception ($F_{1,10} = 2.72$, $P = 0.113$).	30
24.	Density estimates of white-rumped snowfinches throughout the study. The first column is September 2004, the second column is April 2005 and the third column is September 2005.	
	The white columns indicate counts made in the autumn after pika control	
	the previous spring	30
25	Relationships between animal gain per head and per hectare for young animals grown	50
25.	for sale. (Modified from figures provided by Dr David Michalk, based on typical	
	relationships in grazing systems; Jones and Sandlands 1974). (a) Linear decline in	
	production per hectare as stocking rate increases. (b) Accelerated decline in production	
	per hectare as stocking rate increases. Production per hectare at points A and B is the	
	same, but animals at point A have a much higher weight gain because of reduced	
	competition between stock. As the stocking rate is increased beyond B (e.g. to C), overall	
	production declines dramatically. The optimum stocking rate lies between A and B,	

12. (a) Percentage of bare ground and (b) vegetation height, throughout the study. The lines

but it is not feasible to manage for this point, which will vary from year to year depending on the productivity of the season (e.g. growing conditions for pasture). Managing the system around A rather than B is more likely to provide sustainable production.

31

26. Diagrammatic representation of how the system can change permanently from overstocking. Permanent changes (e.g. erosion) arise from having stock numbers at C and result in a further reduction in the productivity of the system and the number of stock that can be carried to C'. Reducing stock numbers at this stage means the system returns to A' and the productivity that once existed at A cannot be recovered.
33

Acronyms and abbreviations

ACIAR	Australian Centre for International Agricultural Research
AusAID	Australian Agency for International Development
CAS	Chinese Academy of Sciences
CSIRO	Commonwealth Scientific and Industrial Research Organisation (Australia)
TAR	Tibet Autonomous Region
TBAAH	Tibet Bureau of Agriculture and Animal Husbandry

Grassland degradation on the Tibetan Plateau: the role of small mammals and methods of control

Anthony D. Arthur¹, Roger P. Pech^{1,2}, Jiebu³, Zhang Yanming⁴ and Lin Hui⁵

Summary

Significant and potentially irreversible erosion is increasing on the grasslands of the Tibetan Plateau. There is some acknowledgment that overgrazing by livestock has contributed to this degradation, but there is also a strong belief by local people that plateau pikas make a significant contribution to the problem. This has led to increasing efforts at pika control using primarily poison baiting with Botulin toxin C. However, this technique has proved largely unsuccessful, particularly in Tibet. There are also serious concerns about the non-target impacts of this method. This project was established: (1) To determine the effectiveness of current techniques for controlling plateau pikas; (2) To determine the effect of pasture management on the need for and effectiveness of control of plateau pikas; (3) To estimate the impact of pika control measures on non-target species. During the project we also gained some additional insights into degradation on the plateau.

Based on local evidence and experience elsewhere, it is clear that overgrazing by livestock is a major issue for the plateau. Livestock numbers on the plateau have more than doubled in the past 50 years and livestock carcase weight has declined, consistent with the system being grazed too heavily by livestock. At the same time anecdotal evidence suggests pika populations have increased, possibly as a symptom of overgrazing by livestock. We found a significant relationship between the number of pika burrows on our study sites and the amount of erosion on these sites, but it is not clear from our study whether overgrazing by livestock causes erosion and pikas are benefited by it or whether pikas cause erosion (or a combination of the two). We believe a significant reduction in livestock grazing pressure is probably required to move the system away from a point where irreversible erosion of the hard turf layer and hence indefinite loss of the system's productivity occurs. It is not clear whether concurrent pika control will be required to achieve this goal.

If control is required, our results indicated that despite immediate pika population reductions of about 90% in spring when Botulin toxin C was used, populations recovered to close to uncontrolled densities in one breeding season. We also found that the current method of conserving forage for winter by restricting livestock grazing over summer in some areas using fences benefited plateau pikas, with higher population densities in these areas, particularly after winter. There was a relationship between the number of pika burrows and the density of the breeding population of white-rumped snowfinches, indicating a potential for impact on this non-target species if pika populations are reduced in the longer term. However, it is currently unclear what biodiversity conservation objectives should be. If pika populations decline in response to reduced livestock grazing pressure may benefit other species. Clearly, completely removing pikas from the system is likely to have significant negative consequences for biodiversity. We have gathered baseline data for avian biodiversity against which future changes could be compared.

- ¹ CSIRO Sustainable Ecosystems, GPO Box 284, Canberra, ACT 2601, Australia
- ² Landcare Research, PO Box 69, Lincoln 8152, New Zealand (current address)
- ³ Tibet Academy of Agriculture and Animal Sciences, Lhasa, Tibet, 850023, People's Republic of China
- Northwest Plateau Institute of Biology, Chinese Academy of Sciences, Xining, Qinghai, 810001, People's Republic of China
- ⁵ Tibet Bureau of Agriculture and Animal Husbandry, Lhasa, Tibet, 850000, People's Republic of China

There are two critical issues for degradation on the plateau. One is to restore already degraded areas—a task that so far is proving extremely difficult. The other is to prevent areas that have limited degradation from degrading further. The latter can be more easily achieved by developing sustainable grazing systems and wildlife management strategies that protect both the livelihoods of Tibetans and the unique biodiversity of the plateau. We discuss this in the final section of the report.

Introduction

Livestock production on the vast grasslands of the Tibetan Plateau forms the foundation of the Tibetan farm economy and herders' lives (Figure 1). These grasslands cover 820,000 km² or 68% of the total area of the Tibet Autonomous Region (TAR) and currently carry about 23 million ruminant animals, producing approximately 170,000 tonnes of meat and 240,000 tonnes of milk annually. Fifteen percent of these grasslands are currently classified as degraded based on significant erosion—degradation is increasing. Grassland degradation has been a problem across much of northern and western China for more than 25 years (Zhang et al. 1998; Zhang et al. 1999; Zhou et al. 2005). During this period numbers of livestock, including yaks (*Bos grunniens*)

and Tibetan sheep (*Ovis aries*), have increased rapidly (Jing et al. 1991; Zhang et al. 2003b; Dong et al. 2004: Figure 2) and it is widely considered that overgrazing plays a significant role in grassland degradation.

In many areas outbreaks of native small mammals, which are then considered pests, have coincided with increases in domestic stock and grassland degradation (Liu et al. 1991; Zhong et al. 1991; Fan et al. 1999; Zhang et al. 2003b). 'Rodents' infest 0.37 million km² of approximately 0.71 million km² of damaged grassland on the Qinghai–Tibet Plateau (Fan et al. 1999). Several species are believed to contribute to degradation of the grasslands but the major pest species is considered to be the plateau pika (*Ochotona curzoniae*). [Note: Plateau pikas are referred to in China as 'rodents' even though they are



Figure 1. Livestock grazing on the Tibetan Plateau in early spring.

part of the rabbit family, *Lagomorpha*]. Plateau pikas are considered pests because they appear to compete with livestock for scarce food resources and because their foraging and burrowing activity may cause erosion (Liu et al. 1980; Xia 1984; Fan et al. 1999).

Plateau pikas (Figure 3) are small lagomorphs (120-170 g for females and 150-210 g for males) endemic to parts of the Tibetan Plateau in the People's Republic of China, India and Nepal (Smith and Foggin 1999; Zhang et al. 1998; Bagchi et al. 2006). They are social animals whose populations tend to be aggregated in the landscape (Smith and Wang 1991; Zong et al. 1991) and can reach very high densities of >350 individuals ha⁻¹ (Wang et al. 1997). They are typically active during the day (diurnal) and interact with their environment through foraging and digging activities, by recycling nutrients, as prey for a suite of top predators, and by constructing burrows that are used as shelter and nest sites by other species (Lai and Smith 2002; Zhang 2002; Zhang et al. 2005). Plateau pikas are therefore considered a keystone species because of their pivotal role in the community dynamics of these high-altitude grasslands (Smith and Foggin 1999). They breed throughout summer during the relatively short vegetation-growing season on the plateau.



Figure 3. A plateau pika in its burrow entrance in early spring on the Tibetan Plateau.

Unlike many other small mammals in these systems, they do not cache food for winter.

Poisoning programs have been used to control plateau pikas on the Tibetan Plateau since 1958. Initially zinc phosphide was used to control various species of small mammals including plateau pikas, plateau zokors (*Myospalax fontanierii*), plateau voles (*Pitymys irene*), and Himalayan marmots (*Marmota himalayana*). By the early 1960s, poisoning cam-

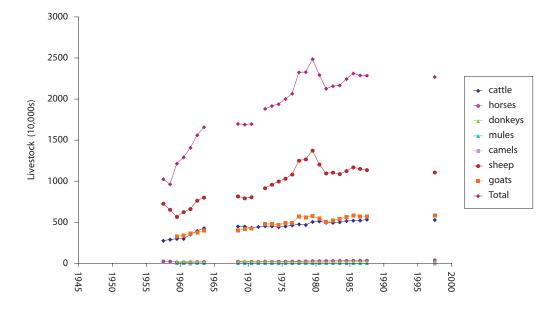


Figure 2. Number of livestock in the Tibet Autonomous Region (Anon 1990, 2000). The total is the number of 'sheep equivalents' based on conversions in Zhang (2003b).

paigns occurred in 20 counties in Qinghai province (north-east of the TAR) alone and more than 208,000 km² of grassland had been treated by 1965. Zinc phosphide was replaced with ammonium fluoroacetate, but both agents caused secondary poisoning (i.e. indirect poisoning of predators that consumed poisoned mammals and direct poisoning of non-target species that consumed poison baits) and so raised concerns about loss of biodiversity through nontarget impacts. In the mid 1980s, anticoagulants, such as diphacinone-Na, and a toxin derived from bacteria, Botulin toxin C, were gradually introduced for controlling populations of small mammals on the Tibetan Plateau. Even though the use of poisons can achieve high, immediate reductions in the number of plateau pikas, populations at lower altitudes on the plateau usually recover rapidly after control (Liang 1981) and these programs have not solved the linked problems of overgrazing and grassland degradation.

In addition to poisoning campaigns against small mammals, fencing has been introduced to the plateau to help manage grazing pressure. This has developed as the system has changed from traditional nomadic herding to a more sedentary lifestyle centred on small villages. For example, in Qinghai province, where private responsibility for land has been in place since 1990, the region around Qinghai Lake, the most developed region for livestock husbandry on the Tibetan Plateau, 20–30% of the total area of usable grassland was fenced by 2004. Changes in land management have been slower in the TAR even though the policy of private responsibility for land was introduced at the same time. In TAR, responsibility for

grasslands was given initially to local town government rather than families. Villages acquired these privileges in 1997 and it was not until 2004 that this was extended to individual farmers. The current estimate is that 9,500 km² of grassland has been fenced in TAR, which is approximately 2.2% of the grasslands used for livestock production (Wu 2005).

Examples of the types of short alpine meadow where plateau pikas are considered a problem and where fences are used to manage grazing pressure of livestock are shown in Figure 4. Livestock grazing is restricted inside fenced areas throughout the summer vegetation-growing period, where limited or no livestock grazing occurs. Outside fences, grazing occurs continually if forage is available. These images are typical of what we observed throughout our study. By the end of winter, practically all above-ground biomass inside and outside fenced areas was removed by the suite of herbivores (stock and plateau pikas). By the end of the summer growing period there was more biomass inside the areas where grazing was restricted, but the vegetation was still generally less than 3 cm tall (quantitative data are shown later in the report).

Our project was conducted in Naqu Prefecture, central Tibetan Plateau (altitude 4,500–4,600 m), approximately 330 km north of Lhasa, the capital of the TAR (Figure 5). This is the major livestock production prefecture in TAR and Government programs had identified it as an area of significant degradation and one with significant pest problems. Fencing and pest control had been used in this area, but grassland degradation was still occurring. Our project was designed to:



Figure 4. Short alpine meadow in early spring (left image) and after the summer growing season (right image). The area inside the fences is reserved for winter grazing (left of fences) while outside the fences grazing occurs throughout the year (right of fences).

- assess how pika populations responded to the current control techniques employed around Naqu
- assess how these responses were influenced by grazing management using fences
- gain some insight into the relationship between plateau pikas and degradation
- gain some insight into how pika control may affect biodiversity on the plateau.

Details of the study

Study sites

Our study was conducted around Naqu where the mean annual temperature is -1.9 °C (ranging from summer high of 22.6 °C in July to winter low of -41.2 °C in January), and the mean annual precipitation is 430 mm, 70% of which occurs between June and August. Livestock production around Naqu occurs on a mix of short alpine meadow comprised mainly of *Kobresia capollifolia* (Figure 4) and wetter areas where the dominant species is the longer, coarser *Stipa purpurea* (Figure 6). The short alpine meadow is the main habitat where pikas are considered a problem and where the majority of the degradation is occurring. We focused our study on this habitat type, but future consideration of the system would usefully include wetter areas. The alpine meadow grows on a hard turf layer 5–10 cm thick, which overlies a loose dark soil (Zhang et al. 2003a). Extensive areas of permafrost occur.

To address our objectives we identified sites where plateau pikas would be controlled during the project and where fencing was used to separate areas that had predominantly winter grazing (rested in summer to conserve forage for winter) from areas that were grazed year-round. This was accomplished in consultation with members of the local Naqu Grassland Management Station. Six sites were identified that allowed us to address the objectives, while anecdotal data were collected from three additional sites (Figure 5). We focus on the six key sites in this report.

Control of plateau pikas

Control of plateau pikas occurs in spring, prior to the pika breeding season. It is carried out by villagers

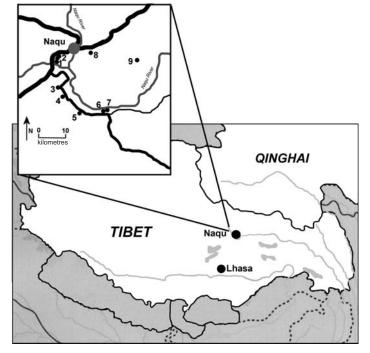


Figure 5. The locations of study sites in Naqu Prefecture, Tibet. Insert: Sites 3–6, 8 and 9 are listed in Table 1; Sites 1, 2 and 7 provided anecdotal information not used for this report.

under the direction of staff from the Naqu Bureau of Animal Husbandry. The Bureau provides Botulin C toxin that is added to wheat bait and placed down pika burrows. During our project, villagers used this method at four of the six main sites we had chosen in consultation with local people (Table 1). Control occurred several days after counts of plateau pikas on Sites 8 and 9 in April 2004. On this occasion, there was no opportunity or resources for post-control counts. Control programs were conducted at Sites 4 and 6 in April 2005, with counts of plateau pikas on each of the 2 days immediately before control and a further series of counts on days 5, 6 and 7 of the post-control period. Control was carried out inside and outside fenced areas over about 35 ha each side of the fence.



- Figure 6. Tibetan yaks grazing on grassland dominated by *Stipa purpurea*. This species occurs in drainage lines and depressions with wetter soil, and is a longer, coarser grass than the grasses in the alpine meadow.
- **Table 1.** Key sites for monitoring plateau pika populations and alpine meadow in areas with different histories of pika control. Plots 'inside' the fence are grazed primarily in winter and plots 'outside' the fence are grazed year-round

Site	Grazing treatment	Pika control	Latitude	Longitude
3	Inside (rested) Outside (continuous)	none none	N31° 21' 07.7"	E92° 01' 38.0"
4	Inside (rested) Outside (continuous)	2005 2005	N31° 19' 26.6"	E92° 02' 35.5"
5	Inside (rested) Outside (continuous)	none none	N31° 16' 32.0"	E92° 05' 38.5"
6	Inside (rested) Outside (continuous)	2002, 2005 2002, 2005	N31° 16' 16.0"	E92° 10' 08.7"
8	Inside (rested) Outside (continuous)	2004 2004	N31° 27' 53.6"	E92° 07' 38.2"
9	Inside (rested) Outside (continuous)	2004 2004	N31° 26' 26.6"	E92° 16' 37.4"

Measuring the response of pikas to control

Methods

At each site, plateau pikas were counted during four sessions, two in spring (24–28 April 2004, 17–25

April 2005) and two in autumn (10–15 September 2004, 13–21 September 2005). Walked transects were used to measure the abundance of plateau pikas at a spatial scale representative of fenced areas (i.e. we sampled from about 9 ha; Figure 7). Surveys were

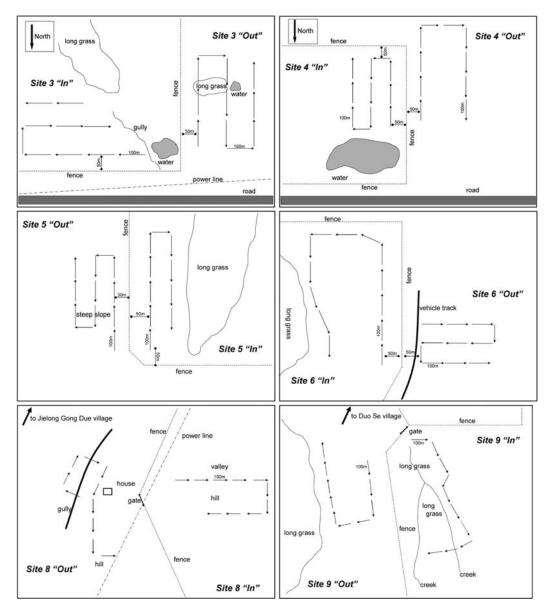


Figure 7. Schematic maps for the plots at the six key sites. The maps show the relationship of the pika transects to local features such as fences and roads. Each 100 m section of a transect is shown as a solid arrow. For most plots, the abundance of pikas was estimated using ten 100 m sections. 'In' refers to the area where grazing was restricted over summer. 'Out' refers to areas grazed all year by livestock.

conducted simultaneously on both sides of the fence ('winter' grazed vs. 'continuously' grazed) at each site between 0900 hr and 1130 hr, which is the period when almost all plateau pikas are present on the surface (Zeng, Wang and Han 1981; Zong and Xia 1987; Zhang et al. 2005). An observer counted all plateau pikas in a 20 m wide belt transect (10 m either side of the centre line), with counts recorded for each of 10 contiguous 100 m sections along a route that sampled the areas inside and outside the fence (i.e. counts covered in total 2 ha inside the fence and 2 ha outside the fence). We assumed all pikas within the strip were observed to derive a density estimate (count per unit area). For each session, the plateau pikas in each area were counted on four mornings, once by each of four observers to account for observer bias. Counts of plateau pikas $(N_t \text{ at time } t)$ were standardised for observer differences using a mixed effects model with observer as a random effect. Log transformation of the data was required prior to analysis. The exact location of the walked transect was not fixed but followed the same general route inside and outside the fence.

Results and discussion

In April 2005, populations of plateau pikas on Sites 4 and 6 had declined by 84–97% by the end of the week following control (poison effect $F_{1,7} = 133.4$, P < 0.0001; Figure 8), indicating highly effective short-term control of pikas using the current technique. We had to assume similar levels of control were achieved on Sites 8 and 9 in the previous year because we could not measure the effectiveness at that time. Based on discussions with the local people this assumption seemed reasonable.

Figure 9 shows the raw data on pika population density (standardised for observer) for the main sites in the study. There were strong seasonal and site differences in the abundance of plateau pikas. The population density in early spring ranged from 0.8-32.7 pikas ha⁻¹ in 2004 and 5.2–30.1 pikas ha⁻¹ in 2005. By the end of summer, populations had increased 2-50 fold in 2004, ranging from 17.5-51.2 pikas ha-1, and 2-37 fold in 2005, ranging from 8.3-41.0 pikas ha⁻¹. These autumn values are less than maximum seasonal densities recorded at lower elevations on the Tibetan Plateau, possibly reflecting lower productivity and a shorter reproductive season at higher altitude. They may also reflect lower levels of degradation around Naqu. For example, in Dari County at an altitude of approximately 4,100 m, Wang et al. (1997) recorded a population density of 374 pikas ha⁻¹. The maximum density we observed based on a single 100 m section of transect was about 130 pikas ha-1.

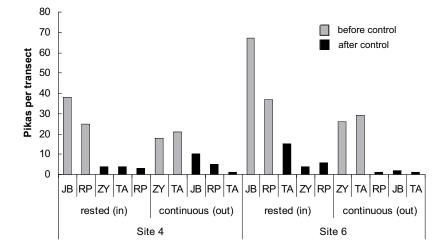


Figure 8. Abundance of pikas at Sites 4 and 6 where control programs were conducted by the local people. The estimates of pika abundance were conducted on two consecutive days before the control programs, and on days 5, 6 and 7 of the post-control period (see Table 1). The observers were Jiebu (JB), Zhang Yanming (ZY), Tony Arthur (TA) and Roger Pech (RP).

When we considered the increase in populations in the breeding season following control, measured as $\ln(N_{t+1}/N_t)$ and standardised to a weekly rate, there was a strong density-dependent increase in plateau pika populations between April 2004 and September 2004 and between April 2005 and September 2005 (ln(density) $F_{1,21} = 178.5$, P < 0.0001; Figure 10). There were slight differences in the relationship between summers with higher increases over the summer of 2004 compared with the summer of 2005 for a given starting population density ($F_{1,21}$ = 12.6, P = 0.002). None of the other factors we tested affected the rate of increase of plateau pikas at this time, including fencing, the biomass of vegetation at the end of the growing season, or the availability of burrows.

The high, density-dependent rate of increase on baited sites resulted in most baited populations returning to high densities after only one summer in 2004 (Figure 11). In 2005, populations on baited sites appeared significantly lower than populations on other sites ($F_{1,10} = 5.75$, P = 0.037), but this was more to do with the underlying site differences than an effect of control. This is evident by comparing Figures 11 a and b, i.e. there was no evidence that the population reduc-

tion on Sites 4 and 6 in April 2005 resulted in any reduction in peak abundances of plateau pikas on these sites in September 2005 relative to other sites (model of relative population density with treatment and fence as factors $F_{3,8} = 0.319$, P = 0.81).

The results indicate that using current techniques greatly reduces the abundance of pikas in the shortterm (by over 90%), but populations recover rapidly over the following summer, such that population sizes appear indistinguishable from uncontrolled populations in the following autumn. An estimated rate of increase of around 0.14 week-1 is within the reproductive capacity of pikas if summer survival of adults and young is very high, but it is possible that immigration from adjacent uncontrolled areas also contributes to population recovery because of the small spatial scale of control currently used. Our data do not allow us to distinguish between the two possibilities. However, behavioural studies suggest that most dispersal occurs at the start of the breeding season and that most pikas (usually males) disperse only to nearby burrow systems (Smith et al. 1990; Smith and Wang 1991)a distance usually less than 20-30 m at our study sites-indicating that in situ reproduction is more likely to drive most of the population increase.

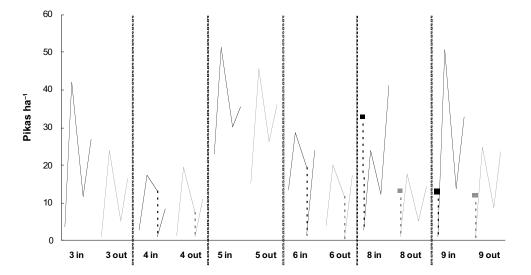


Figure 9. Pika population data obtained throughout the study. The lines follow the population from the first count in spring 2004 to autumn 2004 to spring 2005 to autumn 2005. The dotted line indicates population decline due to control. The squares indicate the starting population density at locations 8 and 9 at the beginning of the study, i.e. before they were controlled. 'In' refers to the area where grazing was restricted over summer. 'Out' refers to areas grazed all year by livestock.

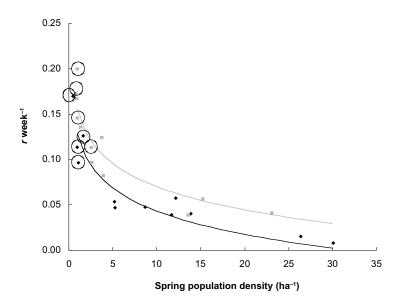


Figure 10. Rate of increase (*r*) over summer 2004 (grey dots and line) and summer 2005 (black dots and line) plotted against the initial spring population density for each year respectively. Populations indicated with open circles were controlled on either side of the fence at two sites in spring 2004 and on either side of the fence at two different sites in spring 2005. $r = \beta_0 + \beta_1 \ln(\text{population density})$ of plateau pikas in number ha⁻¹) + $\beta_2(\text{summer})$ where: $\beta_0 = 0.155$; $\beta_1 = -0.037$; $\beta_2 = 0.0$ for 2004; and $\beta_2 = -0.027$ for 2005. Figure reproduced from Pech et al. (2007).

In Qinghai province pika populations have been reported to recover from <5 ha⁻¹ to pre control density of ca. 140 ha⁻¹ in 2 years (Liang 1981), similar to the rates of recovery we observed. Our results appear to contrast with the highly effective control programs inferred for parts of Qinghai province (Lai and Smith 2002). These authors suggest pika populations have been reduced and maintained at very low densities, but it seems these programs used repeated yearly control of the same area rather than the 'once-off' control strategy used around Naqu and in the studies of Liang (1981).

Effects of fencing on vegetation and pika populations

Introduction and methods

We used the fencing 'treatments' on our sites to determine whether they influenced how pikas responded to control. We also investigated their effect on the vegetation. The step-point technique (Evans and Love 1957) was used to measure the percentage cover of grass, plant litter and bare soil at each site in April, June and September in 2004, and in April and September 2005. At least 400 step-point readings were recorded on each side of the fence at each site. Each point was two steps apart, i.e. with a spacing of 1.0 to 1.5 m. Initially we used three categories: 'grass' included dry grass stems still attached to the roots, 'litter' was all detached plant material lying on the surface and 'bare soil' included stones, small rocks and cryptogam or lichen crusts on the surface. In September 2005, the 'bare soil' category was subdivided into 'loose bare soil', which was usually associated with eroded areas, and 'solid bare soil', usually consisting of a hard turf layer with a high proportion of grass roots and other organic material. After each set of 10 step points, the height of the sward within 1 m of the observer was estimated at that point. A training period was conducted at the start of each session to ensure consistent use of these categories and measurement protocols by observers.

Above-ground biomass was estimated in September 2005 by clipping 41 quadrats ($25 \text{ cm} \times 25 \text{ cm}$) that were chosen randomly within a range of height and cover classes at a sample of the sites. Dominant plant species were recorded for each quadrat. Vegetation was clipped, stored in paper bags, oven dried and weighed. The relationship between biomass (dry weight) and vegetation height and cover was assessed using a linear model, which was then used to calculate biomass based on step-point cover and height measurements carried out at all sessions.

The effect of fencing and session on vegetation cover and height was analysed with a linear mixedeffects model with site and observer as random effects. Proportions were arcsine transformed prior to analysis. Height measurements were log transformed prior to analysis.

Results and discussion

Effect of grazing management on vegetation. A good visual representation of the typical fenceline 'contrast' seen each autumn is shown in Figure 4: no obvious contrast was evident in spring. Figure 12 shows the change in the percentage of bare ground and the height of vegetation for the main sites in the study. Even after the growing season with restricted grazing, the average height of alpine meadow vegetation was <2.5 cm.

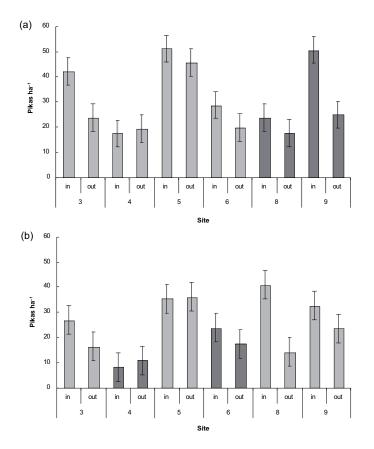


Figure 11. The density of plateau pika populations (±se) at the end of the breeding season in (a) autumn 2004 and (b) autumn 2005. The darker shaded columns indicate sites that were controlled in the preceding spring. Figure reproduced from Pech et al. (2007). 'In' refers to the area where grazing was restricted over summer. 'Out' refers to areas grazed all year by livestock.

There was less bare ground in summer and autumn following the growing season than in spring following winter ($F_{4,48} = 76.73$, P < 0.0001), and less bare ground inside areas conserved for winter foraging (fenced) than outside these areas ($F_{1,5} = 13.9$, P = 0.014; Figure 13a). On average, vegetation was taller in autumn following the growing season than in spring ($F_{3,58} = 521.0$, P < 0.0001), and taller inside areas conserved for winter foraging (fenced) than outside these areas ($F_{1,5} = 18.21$, P = 0.008; Figure 13b). However, there were also significant differences in vegetation height between sites (all terms highly significant in a Site*Session*Fence model).

For the clipped quadrats, vegetation height ($F_{1,31}$ = 49.2, P < 0.0001) and cover ($F_{1,31}$ = 67.0, P < 0.0001) explained 78% of the variation in dry biomass with no significant interaction. The relationship was dry biomass (g m⁻²) = -26.8 + 1.13 (% cover of vegetation) + 2.29 (height of vegetation in mm). Applying this equation to the step-point measurements indicated very low biomass on our sites (Table 2). The main plant species were identified by local scientists as *Stipa* spp., *Kobresia* spp., *Leontopodium hapylloides*, *Potentilla chinensis* and *Carex moorcroftii*.

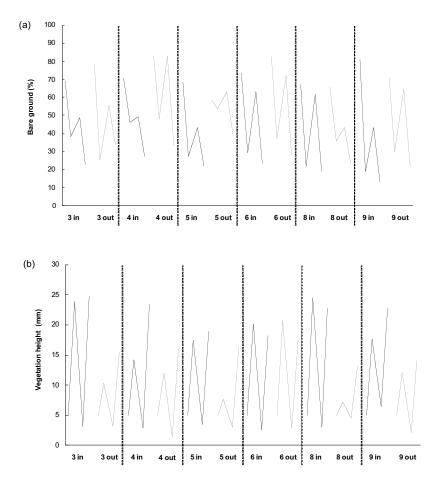


Figure 12. (a) Percentage of bare ground and (b) vegetation height, throughout the study. The lines track the changes from spring 2004 to autumn 2004 to spring 2005 to autumn 2005. 'In' refers to the area where grazing was restricted over summer. 'Out' refers to areas grazed all year by livestock.

Winter decline of pika populations in response to grazing management. There was some evidence that plateau pika populations declined more rapidly over winter outside fences regardless of the starting population in autumn, than inside fences where the population decline was more density-dependent (fence main effect $F_{1,3} = 18.5$, P = 0.02; fence by autumn

density interaction $F_{1,3} = 6.01$, P = 0.09; Figure 14a). This resulted in much higher pika populations in spring 2005 inside fenced areas than outside fenced areas ($F_{1,5} = 27.40$, P = 0.003; Figure 14b), consistent with what we observed at the commencement of the study (Figure 15). This may indicate that the extra vegetation inside fenced areas benefited pikas over

 Table 2. Biomass estimates throughout the study based on the equation derived from measurements conducted in

 September 2005. We assumed the equation derived from autumn data was also applicable to spring data.

Period	Biomass of vegetation (g m ⁻²)		
	Rested over winter (inside)	Continuous grazing (outside)	
April 2004 September 2004 April 2005 September 2005	4.2–26.0 66.5–112.5 20.7–51.9 101.1–125.2	2.8–33.6 43.0–83.4 0.0–47.4 81.3–94.1	

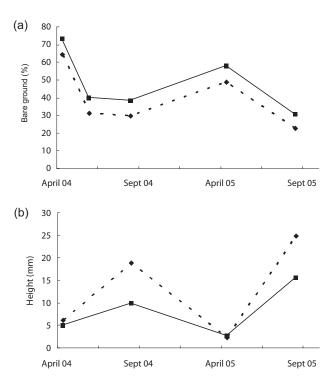


Figure 13. (a) The percentage of ground that was bare inside (dotted line) or outside (solid line) fenced areas. (b) The height of vegetation inside (dotted line) or outside (solid line) fenced areas. Areas inside fences are grazed by livestock mostly during winter. Areas outside fences are grazed year round. Figure reproduced from Pech et al. (2007).

winter, particularly when the autumn population density was relatively low. However, we could find no relationship between the over-winter decline of plateau pika populations and the amount of vegetation where this was used in the analysis rather than treating fence as a factor. *Response of vegetation to pika control.* Although controlled pika populations recovered over the summer period (when vegetation grows in this system) the low post-control population starting point means that if pikas are having a significant impact on the vegetation we should still expect to see

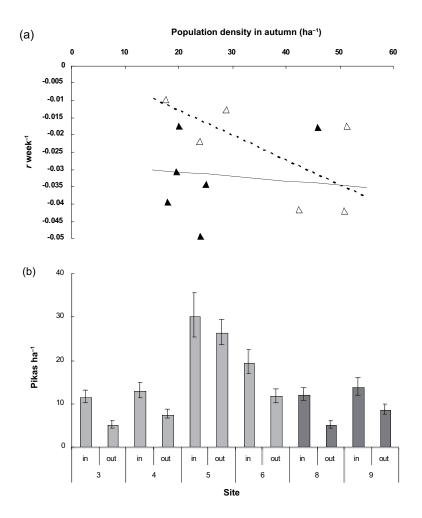


Figure 14. (a) Rate of increase of pika populations over winter 2004/05, given by $(r = \ln(N_{t+1}/N_t))$, plotted against autumn population density in 2004. More negative numbers mean greater rates of decline. Solid line and solid symbols are outside fenced areas (continuous livestock grazing), and dotted line and open symbols are inside fenced areas (rested in summer). (b) Population density of plateau pikas in April 2005 (mean ± se). The darker shaded columns indicate sites that were controlled in spring 2004. Figure reproduced from Pech et al. (2007). 'In' refers to the area where grazing was restricted over summer. 'Out' refers to areas grazed all year by livestock.

some response in the vegetation. This should be observable inside fenced areas, where grazing by livestock is restricted over summer. Compared to areas with untreated pika populations, there was no evidence that poisoning plateau pikas in April resulted in a higher biomass of vegetation inside fenced areas in September ($F_{1,0} = 0.027, P = 0.87$). However, there was a trend towards a higher change in biomass over summer inside fenced areas that were controlled, but this was not statistically significant ($F_{1,10} = 2.017$, P = 0.19; Figure 16). It needs to be stressed that our study was not designed specifically to measure the impact of pikas on vegetation and this type of study should be conducted in the future, incorporating the appropriate grazing treatments. Nonetheless, this result provides further evidence that the current control of pikas appears to have little impact on vegetation cover or biomass in this system.

In April, the alpine meadows had been grazed to uniformly short plant height, <1 cm, with no differences either side of the fences (Figures 4 and 13). This suggests the suite of herbivores remove virtually all usable plant biomass by the end of winter, a conclusion supported by reports from villagers that they need to purchase supplementary food to sustain their animals through winter. If winter is the critical time for food shortage, then there is no benefit of pika control in spring, because pika populations have recovered prior to the following winter. It is possible that controlling pikas prior to winter may provide some benefit to livestock in the following winter, but this could be negated by density-dependent rates of decline over winter and remains to be investigated. It is not known whether pikas can be successfully controlled in autumn, whether this would have a significant effect on the amount of vegetation available to stock over winter, or whether it is economically viable to control pikas. As a rough calculation of the impact of pikas, if: (1) the biomass is 120 g m⁻² at the start of winter (which is 1200 kg/ha, the maximum we observed); (2) we assume the pika population declines uniformly from 50 ha⁻¹ to 30 ha⁻¹ over winter; and (3) we assume the average food requirement of a pika is about 420 g month⁻¹ individual⁻¹ (based on a reported yearly requirement of 5 kg individual⁻¹ for Mongolian pikas); then pikas will consume about 120 kg of biomass ha⁻¹, or 10% of that available, over the 7 months of winter. If pika control was effective at protecting this 10% of food, any effect would be likely to last for one winter only because pika populations would be expected to recover the following summer.

Erosion

Introduction and methods

Erosion is a serious issue on the plateau, although we are not aware of any data documenting changes in the extent of erosion, particularly during the period following large increases in livestock numbers (Figure 2). In some areas we visited in Qinghai prov-

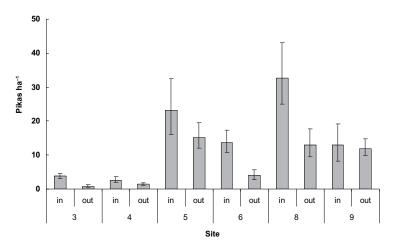


Figure 15. Population density of plateau pikas (mean \pm se) at the start of the study in April 2004. 'In' refers to the area where grazing was restricted over summer. 'Out' refers to areas grazed all year by livestock.

ince the hard turf layer was almost totally gone, exposing loose soil which local people call 'black soil' (Figure 17). At the heart of the issue is whether increased pika populations are a cause of erosion, or a symptom of it, or some combination of the two. Pika populations may have increased for some reason and the increased populations cause more erosion, or overgrazing may have resulted in increased erosion which creates additional burrowing opportunities for pikas and hence increases their populations. We could not investigate this directly in our study, and determining the cause/s of erosion and the path to recovery should be a high priority objective of future experimental research.

As part of our project, we gathered preliminary data on the percentage of black soil at our sites and on the number of burrows (Figure 18). Belt transects were use to count burrow entrances at each site in April and September 2005. All burrow entrances were counted in 10 consecutive $4 \text{ m} \times 100 \text{ m}$ strips set

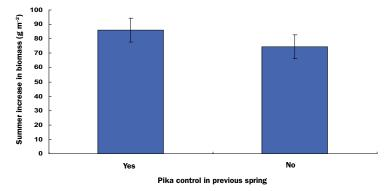


Figure 16. Increase in biomass between spring and autumn on sites with and without pika control. Although a trend was evident, the results were not statistically significant ($F_{1.10} = 2.017$, P = 0.19).



Figure 17. Soil erosion in the Qinghai province. Almost the entire hard surface layer is gone leaving loose soil with low productivity.

out along a route to sample the areas inside and outside the fence. In September, active entrances (characterised by clear openings and fresh soil) and inactive entrances (characterised by openings with undisturbed material such as plant litter or spider webs) were counted separately. It was not possible to distinguish active and inactive entrances unambiguously in April. The percentage of loose soil was determined by the step-point counts.

Erosion was evident on all sites, with most sites having 5–10% of their surface classed as loose soil (Figure 19). These percentages were considerably smaller than some areas in Qinghai province, but Site 5 (outside fence) already showed considerable ero-



Figure 18. Erosion patch, showing the loose subsoil that is exposed when the hard upper soil layer is removed. Pikas often burrow into the soft soil under the hard surface layer.

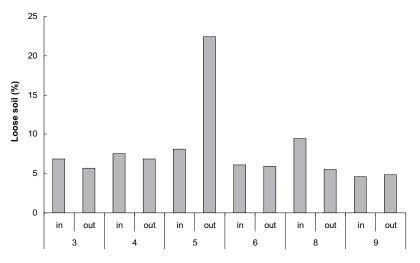


Figure 19. The percentage of loose soil at each site, measured using the step-point technique.

sion. In this case, the slope of the site was probably contributing to the problem.

There was a strong relationship between the percentage of loose soil measured in September 2005 (the first time we measured loose soil) and the number of burrows counted in April 2005 (Figure 20). This is consistent with either pika burrowing contributing to erosion, or pika populations responding to increased erosion. Cause and effect cannot be determined from this type of analysis, but it does suggest some linkage between the processes.

Using data from both inside and outside fences, there were strong relationships between the density of plateau pika populations on our sites and the number of burrow entrances counted in both spring ($F_{1,6} = 12.27$, P = 0.006) and autumn ($F_{1,10} = 19.37$, P = 0.005; Figure 21). Again, this does not tell us whether more pikas lead to more burrows, or easier burrowing conditions lead to more pikas.

On average there were 345 more burrows ha⁻¹ inside fenced areas than outside ($F_{1,5} = 8.31$, P = 0.034). There was some evidence that poisoning plateau pikas in April 2005 decreased the total number of burrows present on poisoned sites the following September by about 33%, while the total number of burrows on untreated sites increased by

about 10% ($F_{14} = 9.77$, P = 0.035). The reduced counts of burrow entrances 5 months after pika control on Sites 4 and 6 in 2005 were unexpected. Entrances through cracks and small openings in the hard turf layer appear to be relatively durable. However, many burrows were located in erosion patches (Figure 18) where lack of constant use could allow them to be covered by loose, friable soil. Trampling by livestock may also collapse the edges covering unused burrows. The reduction was not due to vegetation growing and obscuring burrows from observation following control-our observations of plant reestablishment on loose soil at unused burrows indicate that revegetation could not conceal burrow entrances within one summer, at least in areas with current levels of grazing by livestock.

Our results indicate that in the short-term at least, controlling pikas reduces the number of burrows, but this was not sufficient to prevent populations of pikas from recovering. Whether this could lead to a reduction or reversal in the breakdown of the hard turf layer if pika control is maintained for longer periods is yet to be determined. In Qinghai province, attempts have been made to restore extensive areas of degradation like that shown in Figure 17 by planting a fodder crop (pers. comm. Dr Long Ruijun, Lanzhou

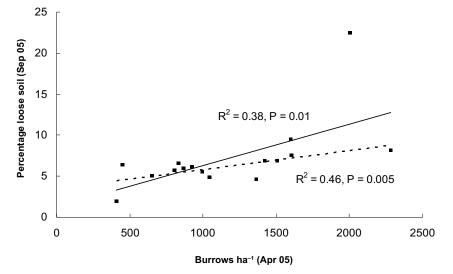


Figure 20. Relationship between the percentages of loose soil measured in September 2005 and the density of burrows counted in April 2005. We used the burrow count from April 2005 rather than September 2005 because the September burrow count was affected by the pika control applied in April 2005 (see below). Solid line: with Site 5 (out) included with the data; dotted line, with Site 5 (out) removed from the data.

University). Small mammal control is necessary during the establishment of this crop. The fodder crop grows well for about 6 years but, after this time, most of the limited nutrients in 'black soil' have been removed and artificial fertiliser is necessary to keep the system going. The crop does little to bind the soil together and is therefore not effective in putting the system on a recovery path where the hard turf layer could be restored.

Restoration is clearly far more difficult than preventing the breakdown of the surface layer in the first place. This is a key issue for the alpine grasslands in TAR that are the foundation for the livelihoods of the local people and also form the headwaters of many of the major rivers that service a large part of South-East Asia. It is essential that the cause/s of the erosion are determined and that management practices are put in place to prevent further erosion. Dr Long Ruijun feels the system can degrade to the state shown in Figure 17 in as little as 15 years, so it is critical that immediate action is taken. Recovery, if possible, may take decades in systems like these if the hard turf layer is lost.

We know that livestock numbers on the plateau have more than doubled in the past 50 years (Figure 2). At the same time there is anecdotal evidence of an increase in plateau pika abundance (Beimatsho,

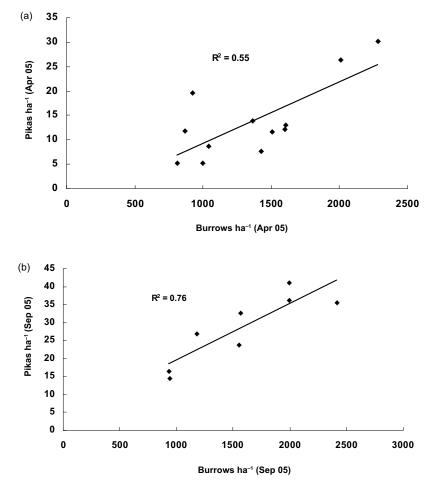


Figure 21. Relationship between the density of plateau pika populations and the total number of burrow entrances. (a) Spring; plateau pikas $(ha^{-1}) = -3.4 + 0.0125$ x burrow entrances (ha^{-1}) (b) Autumn; plateau pikas $(ha^{-1}) = 3.58 + 0.0157$ x burrow entrances (ha^{-1}) . Figure reproduced from Pech et al. (2007).

unpublished report) because something in the system has changed to benefit pikas. This is likely to be due to either a change in pasture composition and/or structure, and/or improved burrowing conditions for pikas due to increased erosion. Another possibility is a longer breeding season for pikas due to climate change (Giorgi et al. 2001), although this might be offset by a change in pasture composition (Klein et al. 2007). It is likely that a reduction in livestock density is required to prevent the system from degrading further and hence moving to a highly degraded 'black soil' state. Work is required to determine how this can be accomplished while maintaining or improving the livelihoods of the local people. A focus on animal productivity will likely be one part of the solution-livestock weights at market have declined as the system has degraded. This is a typical pattern in overgrazed systems (Jones and Sandland 1974). What is not clear is how important concurrent pika control will be to buffer the system from a transition to the eroded black soil state. Ecological research is required to determine whether the pika problem will diminish with a change in livestock grazing practice (reduced grazing), or whether pika control will be required, at least in the initial stages, to help the system to recover to a more resilient state.

Plateau pikas and biodiversity on the plateau

Introduction and methods

Plateau pikas are considered a keystone species on the plateau. They are a major prey item for raptors and their burrows provide nesting sites for many small passerine birds. Because of this, concerns have been raised about the impacts of broad scale pika control on the biodiversity of the plateau (Lai and Smith 2002). These concerns are for both the potential effects of a significant reduction in pika abundance and the direct killing of non-target animals during poison baiting for pikas. These issues are complex ones, because it is not clear what management targets for plateau biodiversity should be. Overgrazing by livestock may be having significant impacts on the biodiversity on the plateau at present, so a shift away from this situation could benefit biodiversity, particularly plant species, but also potentially other organisms that feed on those plants. If pikas are a symptom of overgrazing by livestock then reducing grazing pressure may result in a reduction in pika density with consequential reductions in dependent species. Clearly removing plateau pikas

from the system completely would be likely to have major impacts on biodiversity. For example, in Qinghai province, where intensive and successful pika control has been reported over large areas, the densities of raptor populations have been reduced greatly (Lai and Smith 2002). We have no information on management objectives for conserving biodiversity on the Tibetan Plateau, nor do we have answers from our study about what these objectives should be, but we have collected data on some of the species that may be affected by pika control. These data will provide a baseline against which the impacts of any future management changes can be assessed.

The relatively small scale of control applied to areas covered by our study (about 35 ha each side of a fence) did not allow us to make a direct assessment of the impact of this control on predators of pikas. However, we collected data over hundreds of kilometres which will provide a baseline for changes in the densities of these predators if management changes are implemented in the TAR. On all four project trips we counted the number of large raptors and mammalian predators while driving the 320 km between Lhasa and Nagu. From September 2004, we divided the counts into four segments, reflecting different habitat types and we also counted these species when driving between Naqu and our field sites. This is a broad scale survey method used elsewhere, e.g. bird of prey surveys in Australia, and it covers the distances required to count predators with little additional resources. From September 2005, we counted the small birds at our sites twice per session using walked transects similar to those employed for pikas. Birds were counted over 10 consecutive 100 m long, 50 m wide transects (25 m either side of the centre line).

Results and discussion

Raptors and mammalian predators. We saw small numbers of black-eared kites *Milvus lineatus*, saker falcons *Falco cherrug*, lammergeyers *Gypaetus barbatus* and common kestrels *Falco tinnunculus* on all trips. Mammalian predators were seen very infrequently and included Tibetan foxes *Vulpes ferrilata*, wolves *Canis lupus*, cats (species uncertain) and martens (species uncertain). The only species seen commonly was the upland buzzard *Buteo hemilasius*, a major predator of pikas, and the Himalayan griffon *Gyps himalayensis*, which feeds on carrion. The numbers of buzzards seen on the higher altitude sections closer to Naqu were similar to the numbers seen around Naqu as we travelled to our field sites (Table 3). However, in both September 2004 and April 2005 more raptors were seen around Naqu. It is not clear whether this reflects a real difference in the density of buzzards, or whether it reflects the generally slower speeds travelled on rural roads around Naqu. Nonetheless, this technique suggests that upland buzzard population abundance was relatively high in this area and these data would be sufficient for detecting large changes in the abundance of this species.

Small birds. A range of small bird species was observed on our study sites including the white-rumped snowfinch *Pyrgilauda taczanowskii* (the most common), the rufous-necked snowfinch *P. ruficollis* and Hume's groundpecker *Pseudopodoces humilis*. In April 2005 there was a positive association between the abundance of white-rumped snowfinches and the abundance of pika burrow entrances (Figure 22), but no association with the fencing treatment. This indicates that a reduction in pika burrows could disadvantage this species during spring when they are breeding.

In September 2005 site counts of white-rumped snowfinches indicated a trend towards higher abundance inside fenced areas compared with outside fences (Figure 23) but no clear association with the density of burrow entrances. This suggests that in autumn the local distribution of white-rumped snowfinches might be determined more by the availability

Table 3. The average number of upland buzzards seen per 100 km either on the trip to and from Naqu or between Naqu and our field sites. Few raptors were seen in the lower altitude sections close to Lhasa and data are not shown for these sections

Date	No. of upland buzzards per 100 km		
	Trip to Naqu Section 3 ¹	Trip to Naqu Section 4 ²	Around Naqu ³
April 04	264		—
September 04	17	17	36
April 05	13	21	33
September 05	19	23	21

¹ High altitude wide valley

² Open plateau from top of wide valley to Naqu

³ Observations made between Nagu and field sites

⁴ Sections 1 and 2 combined

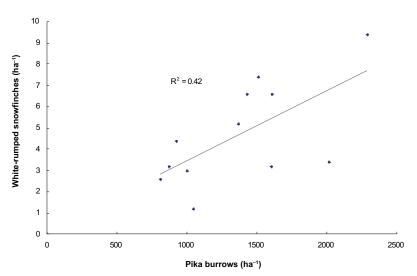


Figure 22. Relationship between the number of pika burrow entrances and the abundance of white-rumped snowfinches in April 2005 ($F_{1,10} = 7.11$, P = 0.024).

of food associated with generally taller grass inside fenced areas than by nest sites in pika burrows.

We found no evidence of any immediate impact of pika control on small birds (i.e. no observations of dead birds), nor any evidence of a longer-term impact (Figure 24). Determining the impact of changed management, or long-term pika control, as reported by Lai and Smith (2002), on the abundance of species such as the white-rumped snowfinch would require further study.

Summary and discussion

The alpine meadow system on the Qinghai–Tibet Plateau is characterised by a hard turf layer which, when broken down, exposes a much looser and less productive soil which the locals call 'black soil'. Ninety percent of the grassland is now considered degraded to some extent (some black soil) and the severity of the degradation is increasing. There is some acknowledgment that overgrazing by livestock

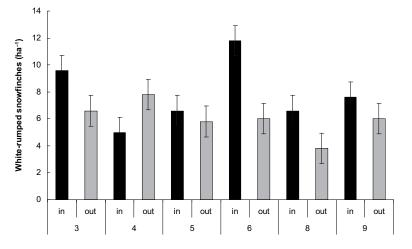


Figure 23. Estimates of the abundance of white-rumped snowfinches (mean \pm se) in September 2005 (autumn). There was a trend towards higher numbers inside fences, with Site 4 the main exception (F_{1.10} = 2.72, *P* = 0.113).

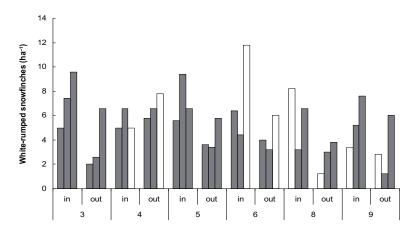


Figure 24. Density estimates of white-rumped snowfinches throughout the study. The first column is September 2004, the second column is April 2005 and the third column is September 2005. The white columns indicate counts made in the autumn after pika control the previous spring.

has contributed to this degradation, but there is also a strong belief by local people that plateau pikas (*Ochotona curzoniae*), a small native mammal, makes a significant contribution to the problem (Beimatsho, unpublished report). This has led to increasing efforts at pika control using primarily poison baiting with Botulin toxin C. However, the efficacy of this technique has been questioned. There are also serious concerns about the non-target impacts of this method.

Based on local evidence and experience elsewhere, it is clear that overgrazing is a major issue for the plateau. Livestock numbers on the plateau have more than doubled in the past 50 years. At the same time livestock carcase weight has declined (TBAAH unpublished data), suggesting that the system has been pushed to a point where animal productivity is declining (Jones and Sandland 1974). This pattern is typical of that seen in natural (Sinclair et al. 2006) and exploited grazing systems and is illustrated in Figure 25. As stocking rate increases competition between stock reduces the weight gain of individual animals. At very high stocking rates overall production declines. Managing the system at lower stocking rates produces equivalent overall production and is more sustainable. The relationships shown in Figure 25 suggest that reducing the stocking rate (say from C to A) would restore the productivity of the system. However, this depends on changes to the system that occur due to having too many stock. High stocking rates can lead to pasture compositional changes and to erosion, which could result in either a permanent reduction in the maximum productivity of the system (Figure 26), or a system that requires considerable inputs to restore its productivity. For example, restoration from the black soil state, which occurs on the plateau when the hard turf layer is lost, may not be possible.

Coincident with increased stocking rates on the plateau, anecdotal information indicates the abundance of plateau pikas has increased also probably because something in the system has changed to benefit pikas. This is likely to be due to either a change in pasture composition and/or structure, and/ or improved burrowing conditions for pikas due to increased erosion. We found a relationship between the number of pika burrows and the amount of erosion, but we cannot determine cause and effect from our study—pikas may be a symptom of the problem of overgrazing, rather than the main cause of erosion. Reducing livestock densities may preclude or reduce the need for pest control, following the concepts of ecologically-based pest management which have been promoted for other systems (Zhong et al. 1991; Singleton et al. 1999; Hinds et al. 2004). However, it is not clear whether erosion and/or pika populations will decrease naturally with reduced stocking rates, or whether concurrent pika control will be required now that pika populations are at high densities.

If pika control is required, then the results from our study indicate that the current strategy of 'onceoff' control in spring with Botulin toxin C on wheat bait is not appropriate in short-alpine meadow habitat. This is the main habitat where pikas are considered a problem by local people. We observed very effective immediate control of pikas (ca. 90% reduction), but pika populations were able to recover rapidly over the following summer breeding season. We also found no clear indication that this control resulted in increased pasture production over summer. The number of pika burrows present the following autumn was reduced, possibly because inactive burrows were filled by adjacent loose soil or by stock trampling on the edges. Our study was too short to determine whether this reduction in burrows would have any implications for erosion patches.

The practice of conserving alpine meadow forage for winter by restricting livestock grazing over summer with fences appears to benefit pikas, with higher populations inside fenced areas after winter than in adjacent areas outside fences. This result is not surprising given the extremely low biomass of vegetation that exists outside fenced areas at the start of winter under current grazing practices-generally much less than 50 g m⁻² (dry weight). The pika population density remains relatively high throughout the winter season inside fenced areas, potentially providing competition to the stock. However, we have no data that directly measured this impact. We estimated that the pika populations would consume about 10% of available biomass. Considering only competition for forage, controlling pikas immediately prior to winter may have more benefit for livestock. However, we do not know whether effective control could be implemented at this time, or if it is feasible for herders to provide the necessary labour at that time of the year, or what it would cost. Population recovery the following summer is also likely to occur, meaning this control would need to be applied every year. We do not know whether this strategy would be useful for dealing with the more serious issue of erosion.

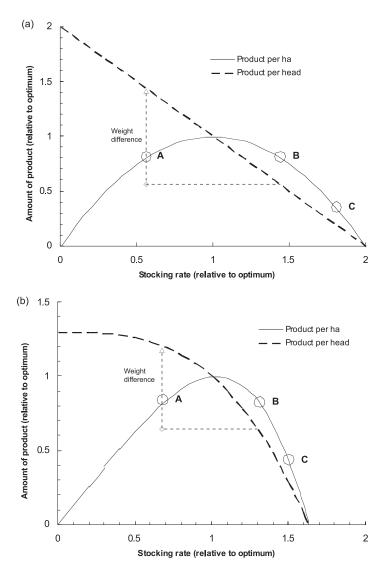


Figure 25. Relationships between animal gain per head and per hectare for young animals grown for sale. (Modified from figures provided by Dr David Michalk, based on typical relationships in grazing systems; Jones and Sandlands 1974). (a) Linear decline in production per hectare as stocking rate increases. (b) Accelerated decline in production per hectare as stocking rate increases. Production per hectare at points A and B is the same, but animals at point A have a much higher weight gain because of reduced competition between stock. As the stocking rate is increased beyond B (e.g. to C), overall production declines dramatically. The optimum stocking rate lies between A and B, but it is not feasible to manage for this point, which will vary from year to year depending on the productivity of the season (e.g. growing conditions for pasture). Managing the system around A rather than B is more likely to provide sustainable production.

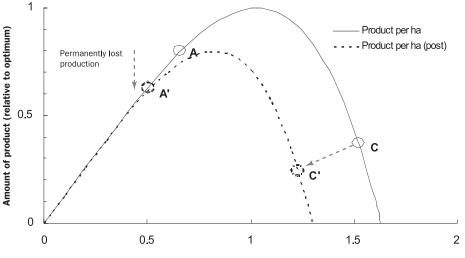
Other studies have indicated that poison baiting can kill non-target species, particular birds (Lai and Smith 2002). In addition, plateau pikas are considered a keystone species because of their pivotal role in the community dynamics of these high-altitude grasslands. Hence, there are concerns about the impacts on biodiversity that broad scale control of pikas may have. This is a complex issue and it is currently unclear what biodiversity conservation objectives should be. It is likely that the current overgrazing by livestock on the plateau is having an impact on biodiversity and a reduction in grazing pressure may benefit biodiversity.

Reducing livestock grazing may result in some reductions in pika populations, with associated reductions in some native species such as groundnesting birds. Completely removing pikas from the system is likely to have significant negative consequences for biodiversity. We have gathered baseline data for avian biodiversity against which future changes could be compared.

Recommendations

Significant degradation has already occurred on the grasslands of the Tibetan Plateau. Around Naqu, where we conducted our study, most areas are showing some signs of degradation, but the hard turf layer is still largely intact. This could change relatively quickly and, if it does, the system may never recover. There are two critical issues for the plateau. One is to restore already degraded areas such as that shown in Figure 17—a task that, so far, is proving extremely difficult. The other is to prevent areas that have limited degradation from degrading further. The latter can be more easily achieved, but a reduction in livestock density is almost certainly required. Work is required to determine how this can be accomplished while maintaining or improving the livelihoods of the local people, some of the poorest people in Asia (Fan et al. 1999). A focus on livestock productivity is likely to be part of this solution (Figure 25).

At the same time, ecological research is required to determine whether pika populations will decline naturally to levels where they are no longer considered a pest following a change in livestock grazing practice (reduced grazing), or whether pika control will be required, at least in the initial stages, to promote recovery of the alpine meadow system to a state where pikas are not benefited. Small mammals, including pikas, have the potential to provide beneficial ecosystem services through nutrient cycling and by direct physical impacts (Brown and Heske 1990;



Stocking rate (relative to optimum)

Figure 26. Diagrammatic representation of how the system can change permanently from overstocking. Permanent changes (e.g. erosion) arise from having stock numbers at C and result in a further reduction in the productivity of the system and the number of stock that can be carried to C'. Reducing stock numbers at this stage means the system returns to A' and the productivity that once existed at A cannot be recovered.

Jones et al. 1994; Jones et al. 1997; Dickman 1999; Smith and Foggin 1999; Zhang et al. 2003a), so complete removal of pikas from the system is likely to be detrimental to its productivity in addition to the potential impacts removing pikas will have on plateau biodiversity. If pika control is required in addition to livestock reduction, then new methods or strategies will need to be developed that are effective.

Ideally, these changes will happen in an adaptive management framework so that responses to management actions can be measured. Large-scale reductions in livestock densities and pika densities in various combinations should be implemented and effort should be made to record the responses of vegetation, erosion, livestock weight and pika populations to these changes. It is essential that sustainable grazing systems and wildlife management strategies are developed quickly to protect the livelihoods of Tibetans and the unique biodiversity of the plateau.

Acknowledgments

This project was co-funded by the Australian Centre for International Agricultural Research (ACIAR), AusAID, the Chinese Academy of Sciences and CSIRO. Steve Henry, Chris Davey, Eddie Gifford, Tony Sinclair, Song Xiaoping, Cai Hai Jian, Baima Cuo, Lydia Li and members of the Grassland Station, Naqu Bureau of Agriculture and Animal Husbandry, provided valuable assistance with field work. Wang Guanglin, Lydia Li and Baima Cuo assisted with essential translation skills. The project could not have been completed without the friendship and co-operation of people at the villages of Duo Su, Qi long Nang ba, Gen ma, Ke ma, Na ka quk and Sang long. This report incorporated suggestions from the project review team, Dr David Michalk and Dr Guo Cong, and from CSIRO internal reviewers, Dr Sue McIntyre and Dr Peter Brown.

References

(All references in Chinese publications are in the Chinese language with English language abstracts.)

- Anon 1990. Statistics of Animal Husbandry in China. China Statistics Press: Beijing.
- Anon 2000. China Statistical Year Book. China Statistics Press: Beijing.
- Bagchi S., Namgail T. and Ritchie M.E. 2006. Small mammalian herbivores as mediators of plant community

dynamics in the high-altitude arid rangelands of Trans-Himalaya. Biological Conservation 127, 438–442.

- Brown J.H. and Heske E.J. 1990. Control of a desertgrassland transition by a keystone rodent guild. Science 250, 1705–1707.
- Dickman C.R. 1999. Rodent-ecosystem relationships: a review. Pp. 113–133 in 'Ecologically-based management of rodent pests', ed. by G.R. Singleton, L.A. Hinds, H. Leirs and Z. Zhang. Australian Centre for International Agricultural Research: Canberra.
- Dong Q., Zhao X., Li Q., Ma Y., Wang Q., Shi J. and Li Y. 2004. Responses of contents of soil nutrient factors and water to stocking rates for yaks in *Kobresia parval* pine meadow. I. Responses to contents of soil nutrient factors and water to stocking rates in summer pasture. Acta Botanica Boreali-Occidentalia Sinica 24, 2228–2236.
- Evans R.A. and Love R.M. 1957. The step-point method of sampling—a practical tool in range research. Journal of Rangeland Management 10, 208–212.
- Fan N.C., Zhou W.Y., Wei W.H., Wang Q.Y. and Jiang Y.J. 1999. Rodent pest management in Qinghai–Tibet alpine meadow ecosystem. Pp. 285–304 in 'Ecologically-based management of rodent pests', ed. by G.R. Singleton, L.A. Hinds, H. Leirs and Z. Zhang. Australian Centre for International Agricultural Research: Canberra.
- Giorgi F., Hewitson B., Christensen J., Hulme M., Von Storch H., Whetton P., Jones R., Mearns L. and Fu C. 2001. Climate change 2001: regional climate information, evaluation and projections. Pp. 583–636 in 'Climate change 2001: the scientific basis. Contribution of Working Group I to the Third Assessment Report of the Intergovernmental Panel on Climate Change', ed. by J.T. Houghton, Y. Ding, D.J. Griggs, M. Noguer, P.J. van der Linden, X. Dai, K. Maskell and C.A. Johnson. Cambridge University Press: Cambridge, UK.
- Hinds L., Pech R. and Singleton G. 2004. Ecologically based rodent management. Pp. 69–77, 98–102 in 'Proceedings of the International Seminar on Brandt's vole management'. Ulaanbaatar, 27–28 September 2004.
- Jing Z., Fan N., Zhou W. and Bian J. 1991. Integrated management of grassland rodent pest in Panpo area. Chinese Journal of Applied Ecology 2, 32–38.
- Jones C.G., Lawton J.H. and Shachak M. 1994. Organisms as ecosystem engineers. Oikos 69, 373–386.
- Jones C.G., Lawton J.H. and Shachak M. 1997. Positive and negative effects of organisms as physical ecosystem engineers. Ecology 78, 1946–1957.
- Jones R.J., and Sandland R.L. 1974. Relation between animal gain and stocking rate—derivation of relation from results of grazing trials. Journal of Agricultural Science 83, 335–342.
- Klein J.A., Harte J. and Zhao X-Q. 2007. Experimental warming, not grazing, decreases rangeland quality on the Tibetan Plateau. *Ecological Applications* 17: 541–557.

- Lai C.H. and Smith A.T. 2002. Keystone status of plateau pikas (*Ochotona curzoniae*): effect of control on biodiversity of native birds. Biodiversity and Conservation 12, 1901–1912.
- Liang J. 1981. On the restoration of population density of plateau pikas and common Chinese zokors after control. Pp. 93–100 in 'Alpine meadow ecosystem', ed. by W. Xia, fasc. 1. Gansu People's Press.
- Liu J., Wang X., Liu W. and Nie H. 1991. Effect of experimental grazing level of Tibetan sheep on rodent communities. I. Analyses of structure and function for rodent communities. Pp. 21–27 in 'Alpine meadow ecosystem', ed. by J. Liu, and Z. Wang, fasc. 3. Beijing Science Press.
- Liu J., Zhang Y. and Xin G. 1980. Relationship between numbers and degree of harmfulness of the plateau pika. Acta Zoologica Sinica 26, 378–385.
- Pech R. P., Jiebu, Arthur A. D., Zhang Y. and Hui L. 2007. Population dynamics and responses to management of plateau pikas *Ochotona curzoniae*. Journal of Applied Ecology 44, 615–624.
- Sinclair A.R.E., Fryxell J.M. and Caughley G. 2006. Wildlife Ecology, Conservation, and Management. 2nd Edition, Blackwell Publishing, Oxford.
- Singleton G.R., Leirs H., Hinds L.A. and Zhang Z. 1999. Ecologically-based management of rodent pests—reevaluating our approach to an old problem. Pp. 17–29 in 'Ecologically-based management of rodent pests', ed. by G.R. Singleton, L.A. Hinds, H. Leirs and Z. Zhang. Australian Centre for International Ecological Research: Canberra.
- Smith A.T., Formozov N.A., Hoffmann R.S., Changlin Z. and Erbajeva M.A. 1990. The pikas. Rabbits, hares and pikas. Pp. 14–60 in 'Status survey and conservation action plan', ed. by J.A. Chapman and J.E.C. Flux. IUCN: Gland, Switzerland.
- Smith A.T. and Wang X. 1991. Social relationships of adult black-lipped pikas (*Ochotona curzoniae*). Journal of Mammalogy 72, 231–247.
- Smith A.T. and Foggin J.M. 1999. The plateau pika (Ochotona curzoniae) is a keystone species for biodiversity on the Tibetan Plateau. Animal Conservation 2, 235–240.
- Wang Q., Jing Z., Wang W., Lang B., Ma Y. and Jiang W. 1997. The study of grassland resource, ecological environment and sustainable development in Qinghai– Xizang plateau. Qinghai Prataculture 7, 1–11.
- Wu G. 2005. Impact of China WTO membership on Tibet rangeland animal husbandry and safeguard measures. Acta Agrestia Sinica 13, 74–77.

- Xia W. 1984. Progress in mammalian ecology in China. Acta Theriologica Sinica 4, 223–238.
- Zeng J., Wang Z. and Han Y. 1981. On the daily activity rhythm of five small mammals. Acta Theriologica Sinica 1, 189–198.
- Zhang Y. 2002. Characteristics of social behavior and adaptation to the alpine extreme environment in plateau pikas (*Ochotona curzoniae*). Post Doctoral Dissertation. The Chinese Academy of Sciences: Beijing.
- Zhang Y., Zhang Z., Wei W. and Cao Y. 2005. Time allocation of territorial activity and adaptations to environment of predation risk by plateau pikas. Acta Theriologica Sinica 25, 333–338.
- Zhang Y., Fan N., Wang Q. and Jing Z. 1998. The changing ecological process of rodent communities during rodent pest managements on alpine meadow. Acta Theriologica Sinica 18, 137–143.
- Zhang Y., Zhang Z. and Liu J. 2003a. Burrowing rodents as ecosystem engineers: the ecology and management of plateau zokor (*myospalax fontanierii*) in alpine meadow ecosystems on the Tibetan Plateau. Mammal Reviews 33, 284–294.
- Zhang Z., Pech R., Davis S., Shi D., Wan X. and Zhong W. 2003b. Extrinsic and intrinsic factors determine the eruptive dynamics of Brandt's voles (*Microtus brandti*) in Inner Mongolia, China. Oikos 100, 299–310.
- Zhang Z., Zhong W. and Fan N. 1999. Rodent problems and management in the grasslands of China. Pp. 316–319 in 'Ecologically-based management of rodent pests', ed. by G.R. Singleton, L.A. Hinds, H. Leirs and Z. Zhang. Australian Centre for International Agricultural Research: Canberra.
- Zhong W., Zhou Q., Sun C., Wang G., Zhou P., Liu W. and Jia Y. 1991. The design for the ecological management of Brandt's vole pest and its application. Acta Theriologica Sinica 11, 204–212.
- Zhou H., Gu S., Zhao X., Zhou L. and Yan Z. 2005. Alpine grassland degradation and its control in the source region of the Yangtze and Yellow rivers, China. Japanese Society of Grassland Science 51, 191–197.
- Zong H., Fan N., Yu F. and Zhu J. 1991. The research on the population spatial patterns of the plateau zokor (*Myospalax baileyi*) and the plateau pika (*Ochotona curzoniae*) in the alpine meadow ecosystem. Acta Ecologica Sinica 11: 125–126.
- Zong H. and Xia W. 1987. Circadian activity rhythms of plateau pikas, *Ochotona curzoniae*. Acta Theriologica Sinica 7, 211–223.



www.aciar.gov.au